

National report of Slovakia

Ing. Karol Smolík

karol.smolik@skgeodesy.sk

Geodetic and Cartographic Institute Bratislava



7th EUPOS Council and Technical Meeting November 9-10 2021, Bucharest, Romania, Online



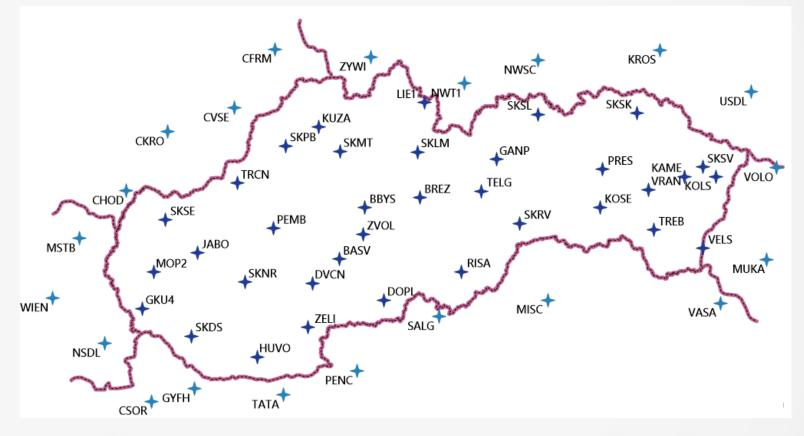
Status in November 2021

15 years of continuous operation

2 200+ active users

35+21 reference stations

GPS, GLONASS, Galileo, BeiDou







Alloy





Choke Ring

January 2021

- Station relocation
 - reinforced-concrete pillar instead of roof monumentation



February 2021

- Station relocation
 - reinforced-concrete pillar instead of roof monumentation





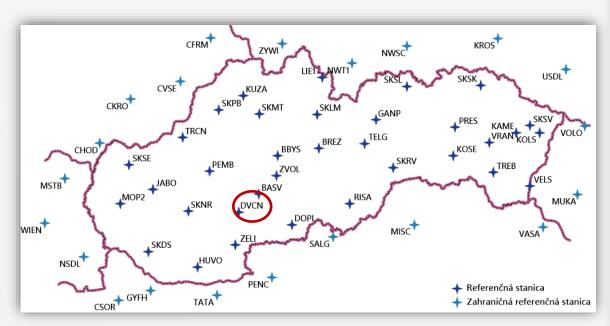


SKLV

ZELI

June 2021

New station in Devičany





DVCN

September 2021

- Station relocation
 - reinforced-concrete pillar instead of roof monumentation



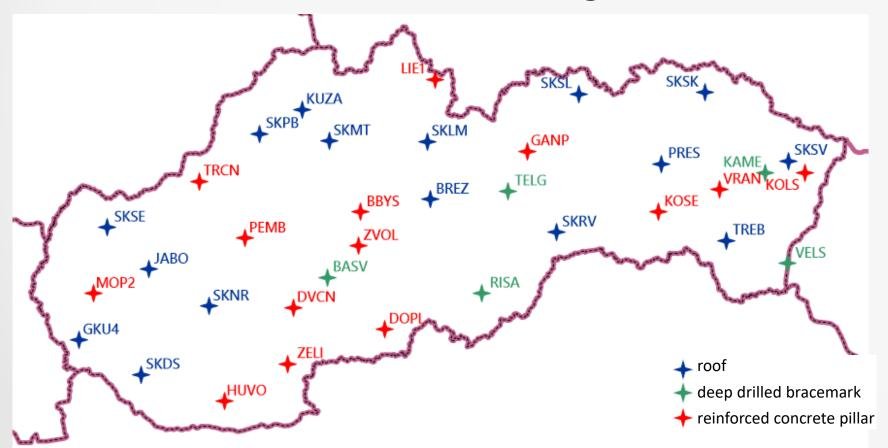




SKV

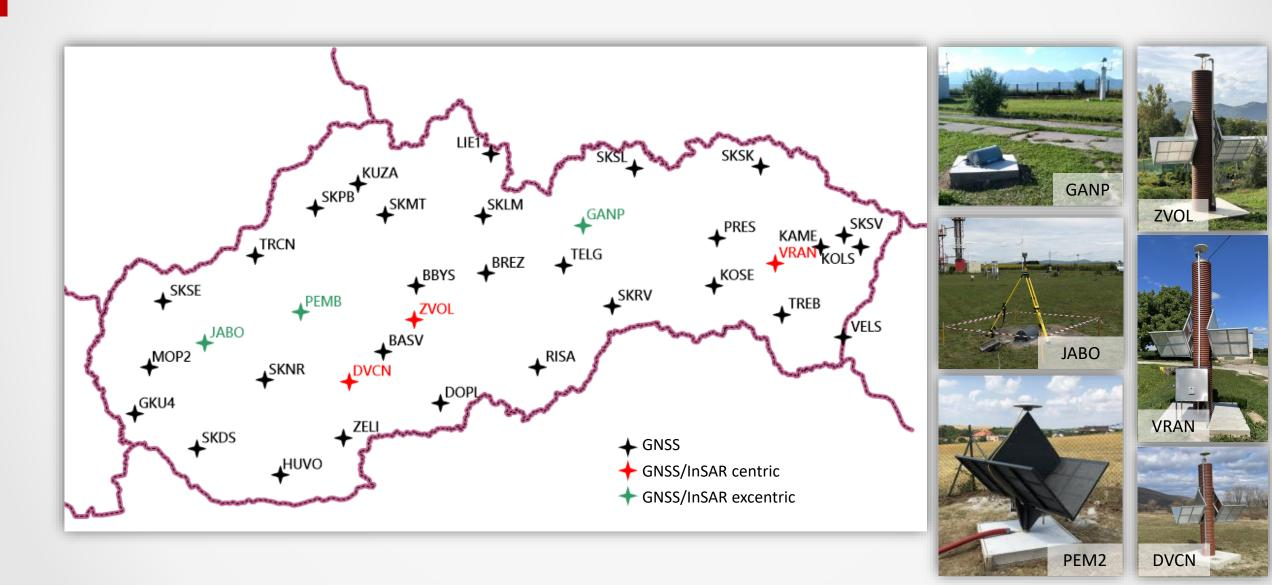
VRAN

 19 of 35 slovakian permanent stations (54%) have monumentation suitable for geokinematics



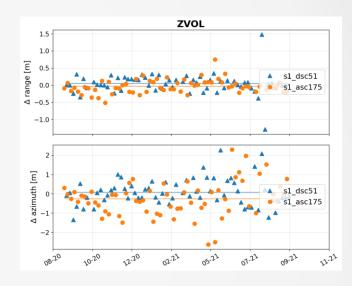



SKPOS GNSS/InSAR collocation



SKPOS GNSS/InSAR collocation

- Collocations helps us to monitor station surrondings stability
- InSAR = new geodetic technique
 - we plan to provide precise coordinates of InSAR reflector phase centers (like coordinates or heights of benchmarks)
 - InSAR reflector coordinates will enable to do correct absolute referencing of InSAR images to ETRS89
 - results from referenced InSAR image processing will be used e.g. for vertical monitoring of Slovakia etc.
- usage of InSAR technology is done in cooperation with Slovak University of Technology





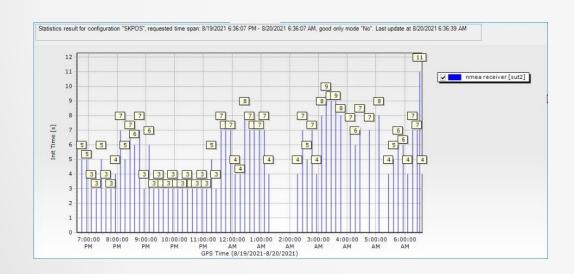
Physical monitoring station


• 2013

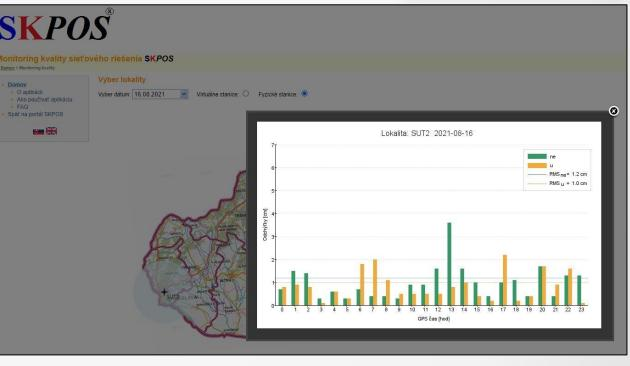
Quality monitoring based on virtual stations

• 2020

New physical monitoring station SUT2







SKPOS Infrastructure

Control software:

Trimble Pivot Platform

- Version 4.3 (Production server)
- Version 4.5 (Backup server)
- Receivers firmware
 - Alloy: 6.12
 - NetR9: 5.52

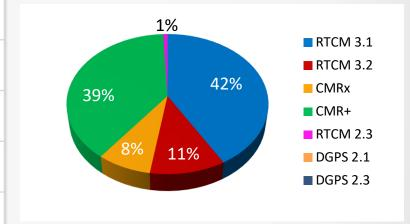




SKPOS – Galileo and BeiDou Full capability Galileo and BeiDou

SKPOS	Component	GPS + GLONASS + Galileo + BeiDou
Hardwara	Antennas	35
Hardware	Receivers	35
Software	RINEX CORS, VRS	
Trimble Pivot	RTK VRS 2018-10-16	

11% of users use Galileo and BeiDou











SKPOS portfolio Data formats – content - charges

Only network solution (Network RTK in VRS concept) is provided.

No single RTK!

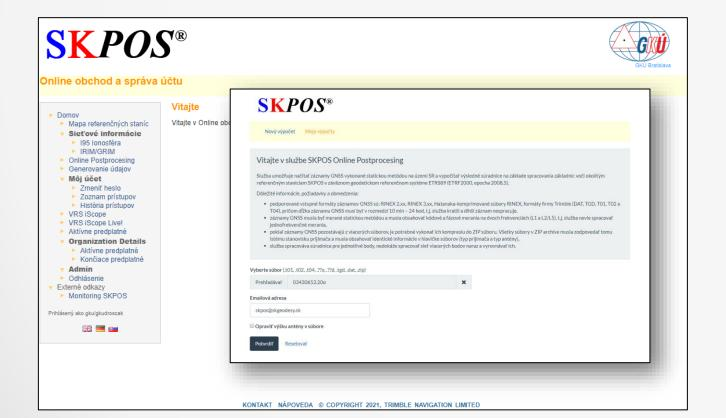
Package	Content	Duration	Format	Flat rate
SKPOS_mm	RINEX 1000 h	year	RINEX 2.x, 3.x	50 €
SKPOS_cm (year)	RTK unlimited + 50 h RINEX	year	RTCM 2.3, 3.1, RTCM 3.2, CMRx, CMR+	50€
SKPOS_cm (month)	RTK unlimited	month	RTCM 2.3, 3.1 RTCM 3.2, CMRx, CMR+	19€
SKPOS_dm	DGNSS unlimited	year	RTCM 2.1, 2.3	20€

SKPOS portfolio Data formats

Mountpoint	Data format	GNSS	Data rate
SKPOS_DM_SVK	RTCM 2.1	GPS	0.1 kB/s
SKPOS_DM_SVK_23	RTCM 2.3	GPS, GLO	0.2 kB/s
SKPOS_CM_23	RTCM 2.3	GPS, GLO	0.8 kB/s
SKPOS_CM_31	RTCM 3.1	GPS, GLO	0.3 kB/s
SKPOS_CM_32	RTCM 3.2 MSM5	GPS, GLO, GAL, BDS	1.0 kB/s
SKPOS_CM_32_MSM7	RTCM 3.2 MSM7	GPS, GLO, GAL, BDS	1.1 kB/s
SKPOS_CM_CMRx	CMRx	GPS, GLO, GAL, BDS	0.4 kB/s
SKPOS_CM_CMRplus	CMR+	GPS, GLO	0.3 kB/s

SKPOS Online Postprocesing

- Application for calculating static measurement
- Based on Trimble Pivot Platform





Online Postprocesing

http://skpos.gku.sk

Vstupné informácie

ID výpočtu: Nahrané súborv:

ané súbory: 03430310.2

m: 03/09/2020 09:33:33 UTC (MM/DD/YYYY HH:MM:SS)

Prijímač

Označenie: TRIMBLE R10-2

inténa

Označenie: TRMR10-2 NONE Výška [m]: 1.850

Referenčný bod: Bottom of antenna mount

Informácie o výpočte

Začiatok merania: 01/31/2020 15:10:20 UTC Koniec merania: 01/31/2020 15:25:35 UTC

Metóda merania: Static

Interval záznamu: 5 s Tvp efemeríd: Broadcast

Referenčný systém: ETRS89 (ETRF2000 epocha 2008.5)

Tektonická platňa: Eurasia

Základnice (referenčná stanica - určovaný bod)

Referenčná stanica	Dĺžka základnice [km]	Štatistika observácii GNSS (spolu / využiteľné / využité / %)	Počet použitých družíc GNSS
SKPB	3.26	916 / 183 / 184 / 101%	8 GPS / 8 GLN / 7 GAL / 8 BDS
KUZA	21.68	916 / 183 / 184 / 101%	8 GPS / 7 GLN / 7 GAL
SKMT	33.96	916 / 183 / 184 / 101%	8 GPS / 7 GLN / 7 GAL
CVSE	41.83	916 / 183 / 184 / 101%	8 GPS / 6 GLN / 7 GAL
TRCN	42.95	916 / 183 / 184 / 101%	8 GPS / 7 GLN / 7 GAL
PEMB	57.16	916 / 183 / 184 / 101%	8 GPS / 7 GLN / 7 GAL

Výsledok pre bod: stat

ETRS89 (ETRF2000 epocha 2008.5) Súradnice vztiahnuté k meranému bodu			
Súradnica Hodnota σ [m]			
X [m]	3965694.912	0.004	
Y [m]	1325047.208	0.002	
Z [m]	4800759.792	0.005	
Elipsoidická šírka	49° 08' 10.93740" N	0.004	
Elipsoidická dĺžka	18° 28' 33.18411" E	0.002	
Elipsoidická výška	350.234 m	0.005	

Informácie o reporte

Verzia softvéru: 4.3

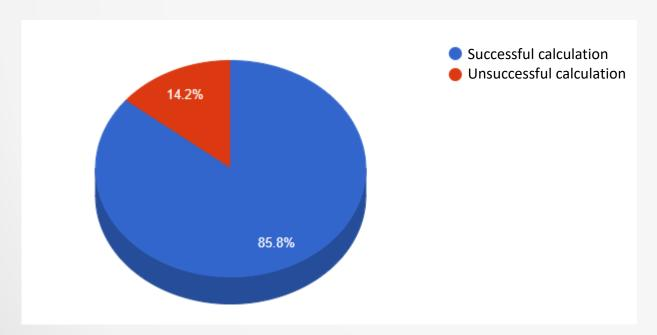
Dátum vytvorenia: 03/09/2020 09:33:59 UTC

Podľa ods. 4.9. Všeobecno obchodných podmienok pre poskytovanie produktov a služieb SKPOS, za kvalitu a výsledky získané prostredníctvom využívania Tovaru a Portálu zodpovedá Odberateľ.

SKPOS Online Postprocesing

SKPOS Online Postprocesing

- 1120 calculations per year
- Customized report
 - standard deviation checker
- 14% unsuccessfully calculation



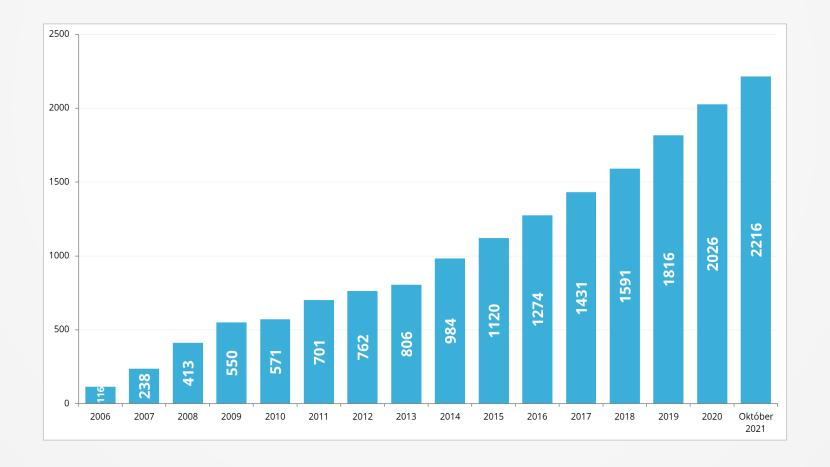
Výsledok pre bod: XVII

ETRS89 (ETRF2000 epocha 2008.5)			
Súradnice vztiahnuté k meranému bodu Súradnica Hodnota σ [m]			
X [m]	3936650.070	0.140	
Y [m]	1560095.526	0.063	
Z [m]	4753871.679	0.151	
Elipsoidická šírka	48° 29' 52.76563" N	0.033	
Elipsoidická dĺžka	21° 37' 6.37226" E	0.023	
Elipsoidická výška	163.066 m	0.212	

Upozornenie: červenou hodnotou sú zvýraznené smerodajné odchýlky prekračujúce resp. 0,05m pri elipsoidickej výške. Zvážte prosím vhodnosť výsledkov pre Vašu prá

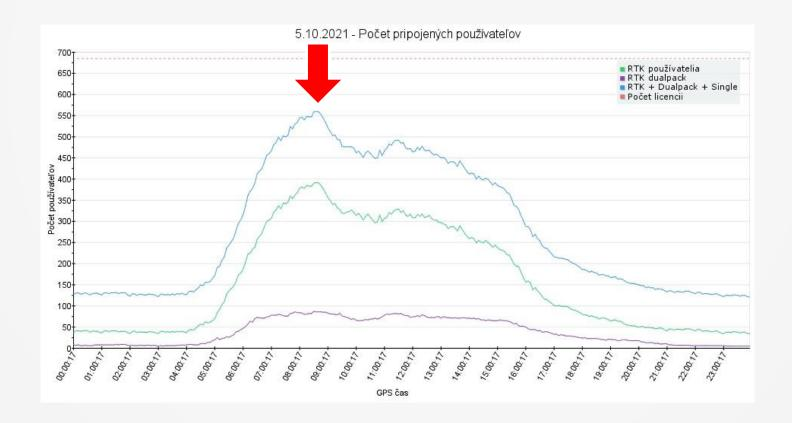
Number of users

Number of users: 2216 (Nov. 2021)



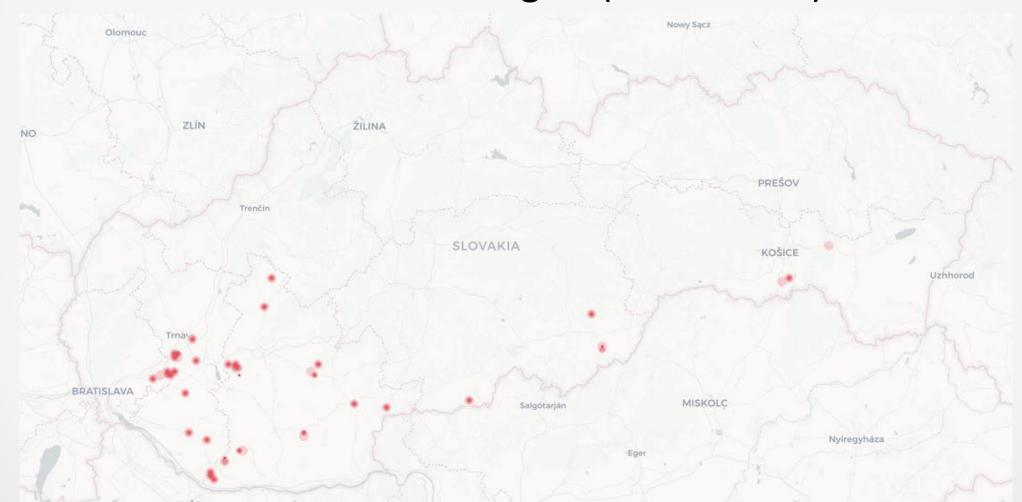
Maximum simultaeous login

Maximum 560 simultaneous logins (2021-10-05)



Maximum simultaeous login

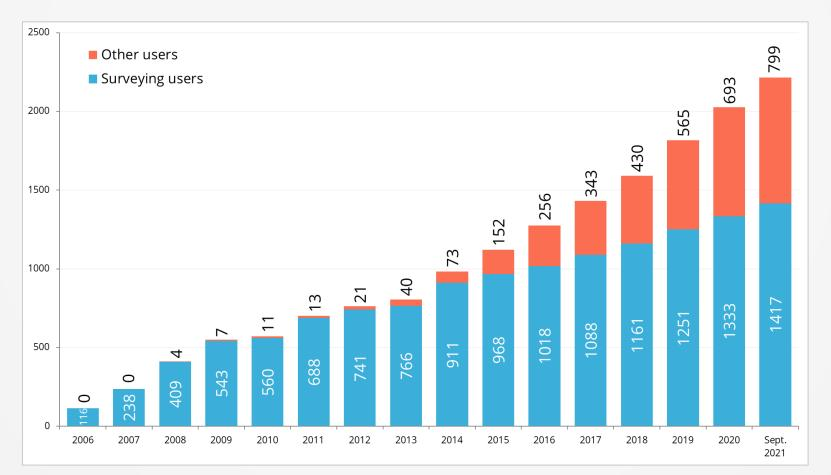
Maximum 560 simultaneous logins (2021-10-05)



Type of users

Since 2017 more new SKPOS users were from non geodetic

field



15 years of SKPOS Conference for users

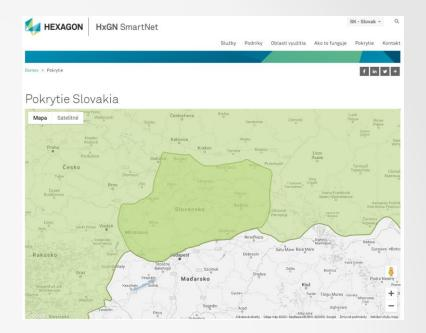
- 2021-10-13 for geodetic, cartographic and cadastral authorities
- 2021-10-20 for all users and invited guests
- Together 317 participants (offline, online)
- Presentations and videos are available at SKPOS web





Private GNSS networks in Slovakia

- Only 1 private GNSS network in Slovakia: HxGN SmartNet
- Surveying law in Slovakia:
 - all surveyors must connect to:
 - active geodetic controls (SKPOS)
 - passive geodetic controls (geodetic benchmarks)
- HxGN SmartNet use "hole" in the law and declare their Permanent reference stations as stations set up on passive geodetic points
- In reality:
 - Mismatch because HxGN SmartNet provide network solution (MAX, VRS, ...)
 - HxGN SmartNet is not monitored, coordinates are not checked and not valided
- Slovak geodesy, cartography and cadastral authority plan to Open this topic and change the law





Thank you for your attention

Ing. Karol Smolík

karol.smolik@skgeodesy.sk



7th EUPOS Council and Technical Meeting November 9-10 2021, Bucharest, Romania, Online

